#### Dense Water Flows - Effects of rotation

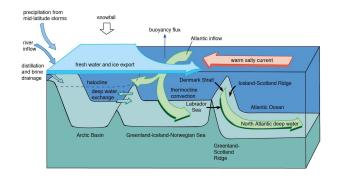
Jarle Berntsen<sup>1</sup> and Guttorm Alendal<sup>1</sup>

<sup>1</sup> Department of Mathematics, University of Bergen, Norway

JONSMOD 2016 in Oslo, May 2016

# The Arctic (From Untersteiner and Carmack 1990)

#### Interactions between watermasses in the Arctic



## Small Scale Mixing Processes in the Ocean

From the home page of GFDL, Princeton, 2015

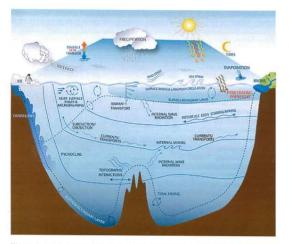


Figure 1. A schematic of the small scale mixing processes in the ocean

## **Gravity currents**

- From the shelves into the deep ocean
- Between ocean basins
- Reservoir of potential energy
- To kinetic energy
- Steering and mixing due to topography
- Non-linear steepening balanced by non-hydrostatic effects
- The role of secondary circulation
- Important to the overall global mixing
- How shall we parameterize mixing and steering due to unresolved processes in gravity flows?



## Overflows in the Faroese Channels - Mauritzen et al. 2005

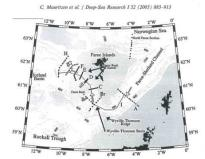


Fig. 1. Map of the Faroese Channels, with place names. Water depths less than 500 m are shaded. Isobaths shown: 650, 800, and every 500 m thereafter. The station locations are indicated with dots, and the various sections are indicated by letters. Also indicated is a crude schematic (onen vectors) of the circulation in the resion.

884

# Overflows in the Faroese Channels - Borenäs and Lundberg 1988

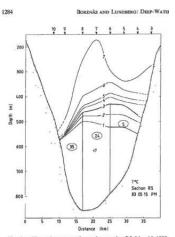


Fig. 4a. Thermal structure observed on section RS, May 15, 1983. Low-numbered stations are on the Faroe side of the channel and the dashed curves indicate extrapolation. Averaged downchannel velocities (centimeters per second) below the 3°C isotherm for stations R3-5, R3-7, and R5-9 are shown within ovals.

### Dense Water Overflow in Faroese Channels

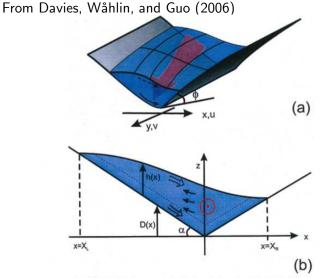
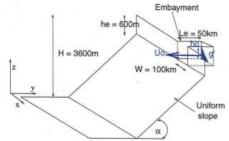


Fig. 9. Sketch of the dense current, showing the main along-channel flow (red), the bottom (solid arrow) and interfacial (dashed arrow) frictional transports, and the secondary return flow (small solid arrows). Also shown is the coordinate system and some of the notations used.

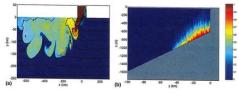
# The Dynamics of Overflow Mixing and Entrainment (DOME) test case

From Legg, Hallberg and Girton (2006)



#### DOME results

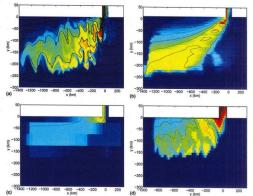
MITgcm results DX = 500m, DZ = 30mTracer distribution after 13 days (Legg, Hallberg and Girton 2006)



#### DOME results

MITgcm results a) DX = 2.5km, DZ = 60m, b) DX = 10km, DZ = 144m

c) DX = 50km, DZ =144m, d) HIM DZ =10km, 25 isopycnal layers



## Ekman drainage - Shapiro and Hill 1997

#### Importance of downslope Ekman drainage

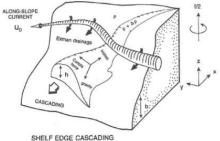
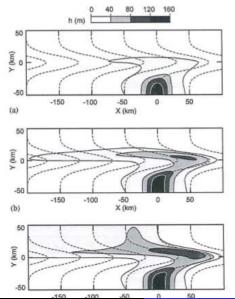


Fig. 1. Schematic of cascading and current-forced Ekman drainage on a continental slope.

# Steering in Canyons - Wåhlin 2002

Ekman trannsports converge inside topographic depressions





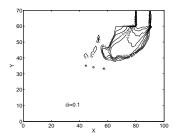
## Dense water cascading on a steep slope

- Wobus, Shapiro, Maqueda, Huthnance 2011
- POLCOMS and laboratory experiments on rorating table
- Necessary conditions for correct representation of the descending plume:
- No slip bottom boundary condition Traditional square drag law fails
- Increased resolution over the BBL
- Note: Non-hydrostatic model not necessary to capture main features
- The role of secondary circulation
- They point at the need for improved parameterizations




# DOME experiments BOM DX = 10 km - with wide canyon

#### 50 equidistant sigma-layers



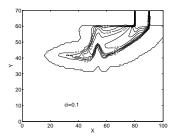
Results after 50 days - No-slip BC



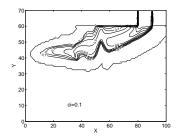
Results after 50 days - Usual drag law

# DOME experiments BOM DX = 10 km - with wide canyon

#### 340 sigma-layers - very fine over the BBL




Results after 50 days - No-slip BC




Results after 50 days - Usual drag law

# DOME experiments BOM DX = 10 km - with wide canyon

340 sigma-layers - very fine over the BBL Results along mid-canyon of  $\rho'$ 



Results after 50 days - No-slip BC



Results after 50 days - Usual drag law

### The DOME experiments - reflections

- When will the plume be steered down the canyon?
- Focusing of dense water in the canyon
- Ekman drainage down slope weak
- Many parameters: The flux, the width and depth of the canyon
- Rossby number
- Ekman number

## The Overflow Transport East of Iceland

From Østerhus, Sherwin, Quadfasel, and Hansen (2008)



Fig. 18.1 The overflow of dense water between Greenland and Shetland consists of the Denmark Strait (DS) overflow (dashed arrow) and the three eastern overflows: the Iceland-Faroe Ridge (IFR), the Faroe Bank Channel (FBC), and Wyville Thomson Ridge (WTR) overflows. (Based on Hansen and Østerhus 2000)

## Open questions

- The IF overflows Pathways Hansen and Østerhus
- Entrainment- detrainment downstream of the FBC
- Merging of the FBC and IF branches
- Ability of models to capture the water mass transformations

# A range of model regimes

#### From Vidar Lien (2015)

Regime	Model application	
Not plume permitting	Climate models	AL.
Plume permitting	Regional models	
Plume resolving	High-res regional models	
Secondary circulation permitting	Ultra-high res models	
Secondary circulation resolving	Idealized models	<b>→</b> H

- We need to ensure that the water mass transformations across are 'correct'