

Joint Sediment Initiative - Meuse

Proposal for a cross-boundary sediment study in the Meuse Basin

Joint Sediment Initiative - Meuse

Proposal for a cross-boundary sediment study in the Meuse Basin

Ir. Hermjan Barneveld Dr. Benjamin Dewals Dr. Roy Frings Wageningen University (NL) Université de Liège (B) Rijkswaterstaat (NL)

Relevance

Importance – Bedeutung - Belang



The Meuse is a dynamic river

constantly reshaping its channel by the processes of erosion and sedimentation



The cuesta landscape of the Paris Basin (near Neufchâteau, F)

The Meuse is a dynamic river

constantly reshaping its channel by the processes of erosion and sedimentation



The Meuse valley in the Ardennes (near Freÿr, B)

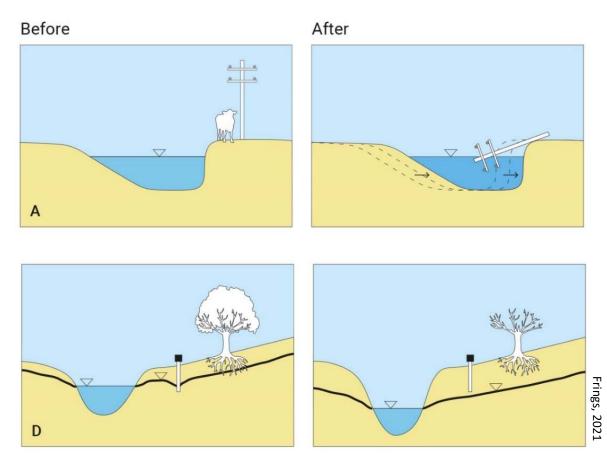
The Meuse is a dynamic river

constantly reshaping its channel by the processes of erosion and sedimentation



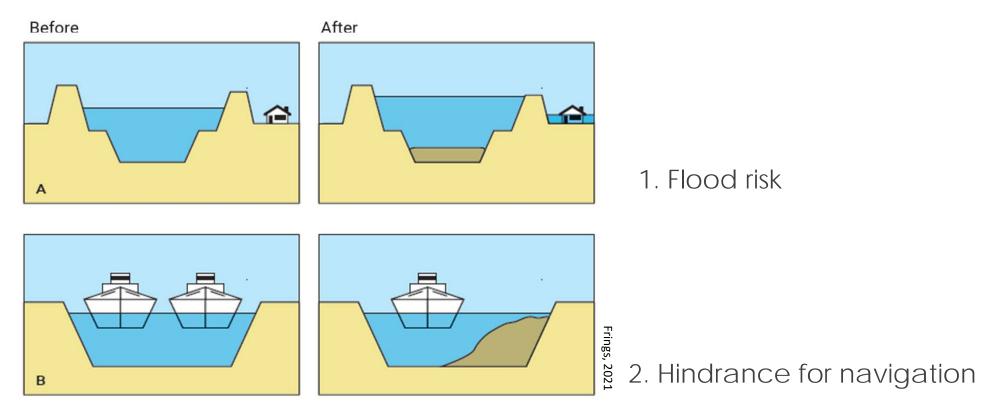
The Meuse delta (Province of Brabant, NL)

Problems due to erosion

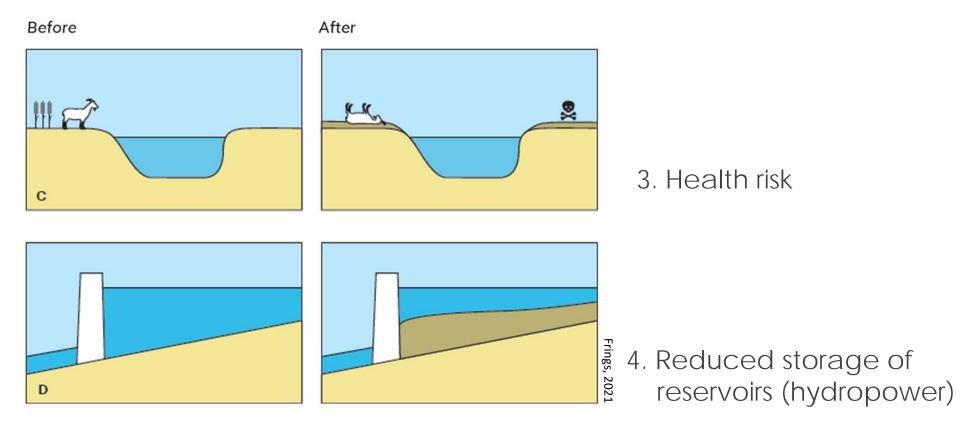


- 1. Loss of land
- 2. Damage to infrastructure
- 3. Falling groundwater levels and there is much more...

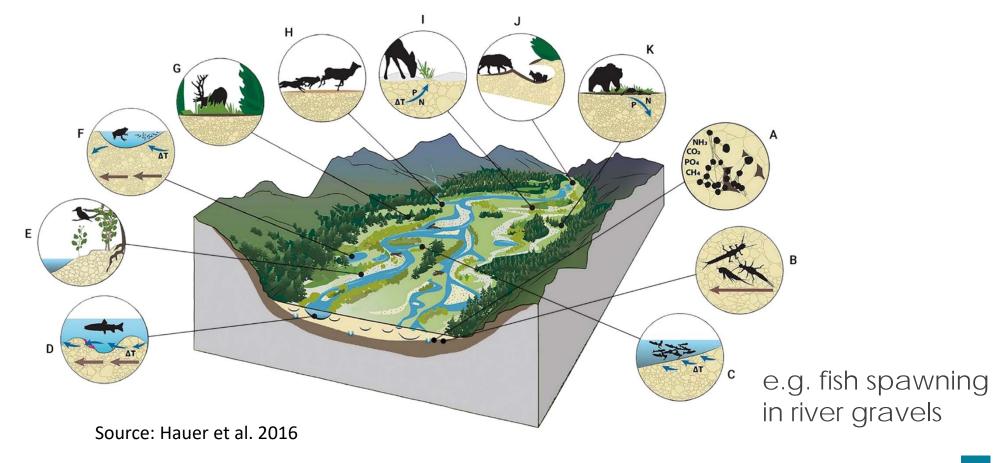
Problems due to sedimentation



Problems due to sedimentation



The ecological need for erosion and sedimentation





Vision - Vision - Visie



It is time for new forms of river management

If we wish to continue utilising the riches offered by the river, to fight the threats of the river effectively and to halt the regression in biodiversity:

River management must be (1) integrated, (2) sustainable and (3) river basin-wide

(International Meuse Commission, 2002: Treaty of Ghent)

→ For water and sediment

Why?

- Better river management
- Cost reduction
- Fits within EU's strategic aims/programmes

E.g., sustainability, climate adaptation, WFD, Natura2000, Green Deal, Floods directive

Objective of this idea

Objectif – Ziel - Doel



Objective

To get insight in the sediment dynamics of the Meuse on the basin scale

and to understand the influence of humans and climate thereon

→ by bringing together existing knowledge




Valuable building blocks

L'étude sédimentaire - Mission "Connaître le fleuve"



Une étude sédimentaire pour anticiper...



EPAMA

Research questions

- How much sediment is moving?
- What grain size fractions are involved?
- Where does the sediment come from?
- Where is it going?
- How will climate change affect the processes of erosion and sedimentation?
- What will be the effect on biodiversity, flood safety and the human use of the river?
- What is the effect of human interventions such as dams, weirs, dredging, bank and bed protection and water extraction?



Working packages

Paquets de travail - Arbeitspakete - Werkpakketten



Working packages (first ideas)

- 1. Basin-wide overview of **bed level changes**
- 2. Quantification of the **fluxes** of mud, sand, and gravel
- 3. Identification of the **sources and sinks** of the sediments (sediment budgeting)
- 4. Unravelling the effects of climate and humans
- 5. Identification of **knowledge gaps** (setting a research agenda)
- 6. Inventory of suitable management options

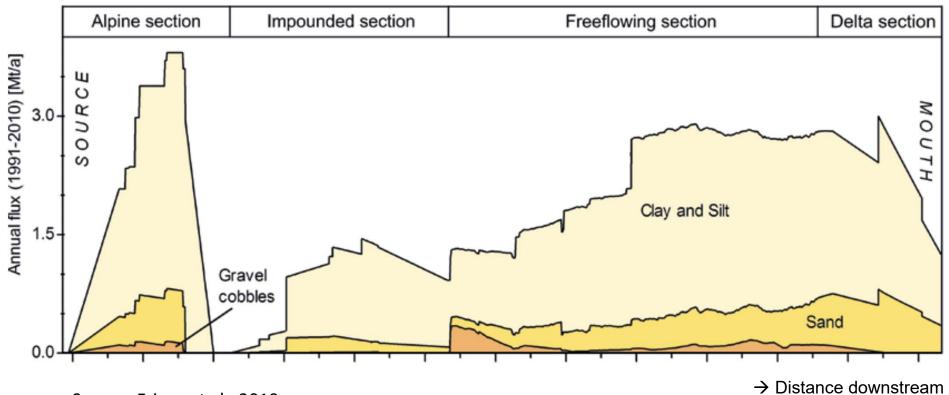


Examples from other rivers

Exemples - Beispiele - Voorbeelden



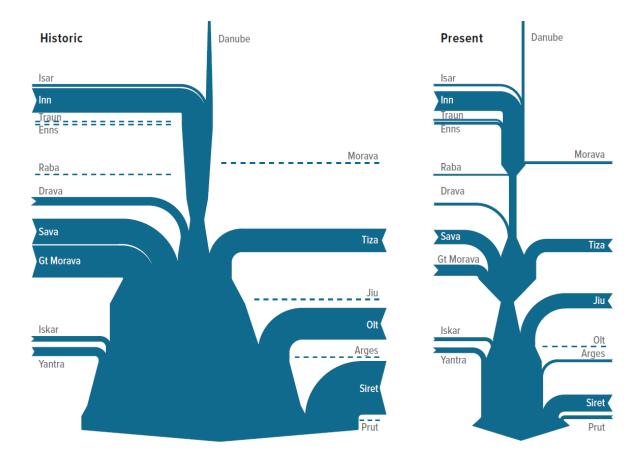
Rhine



Source: Frings et al., 2019

24-

Danube



Source: DanubeSediment, http://www.interregdanube.eu/approvedprojects/danubesediment

International sediment management plans



THE SEDIMENT MANAGEMENT CONCEPT OF THE ICPER

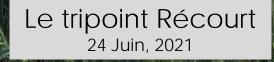
Recommendations for a good sediment management practice in the Elbe

All over the world, river basins are under pressure from human activities that affect their chemical and ecological statuses and exhaust available are a share in the catchment are share of at least 10% of the susp

Elbe

Merci – Vielen Dank – Bedankt!

Ir. Hermjan Barneveld Dr. Benjamin Dewals Dr. Roy Frings Wageningen University (NL) Université de Liège (B) Rijkswaterstaat (NL)



What do you think?

Please fill in the poll in the chat!

