

Framework

- > 20% of EU's coastline affected by erosion (EU commission)
- > France: 35% of sandy coast, half subject to erosion (Eurosion 2004)
- Erosion is amplified during storm events and can lead to sudden failures of dune systems due to hydrodynamics and morphodynamics mecanisms
- > Besides, high stakes are protected by coastal dunes
 - Necessity to assess, anticipate and mitigate coastal flooding due to sand dunes breaches





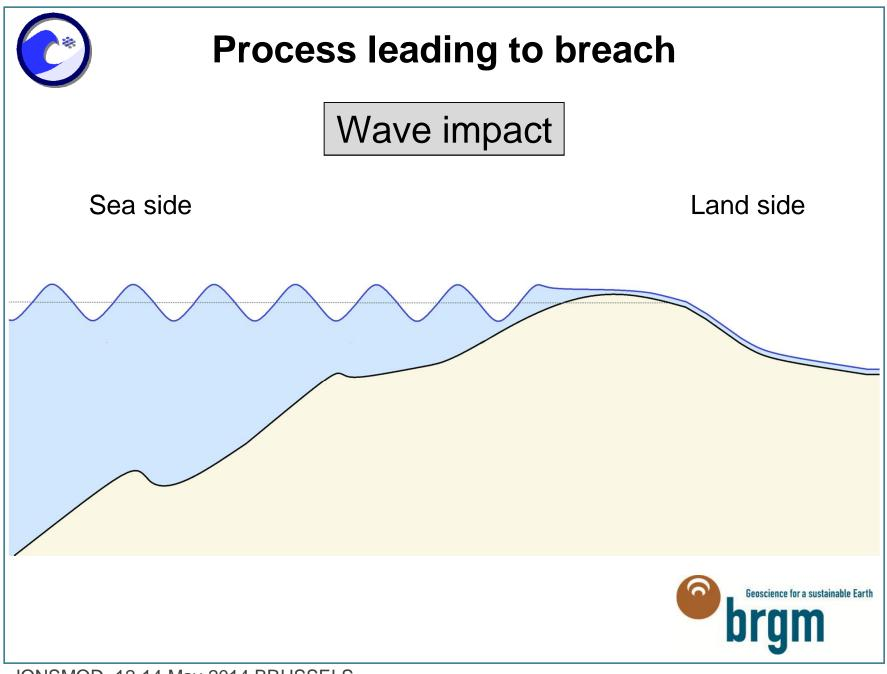
Aim

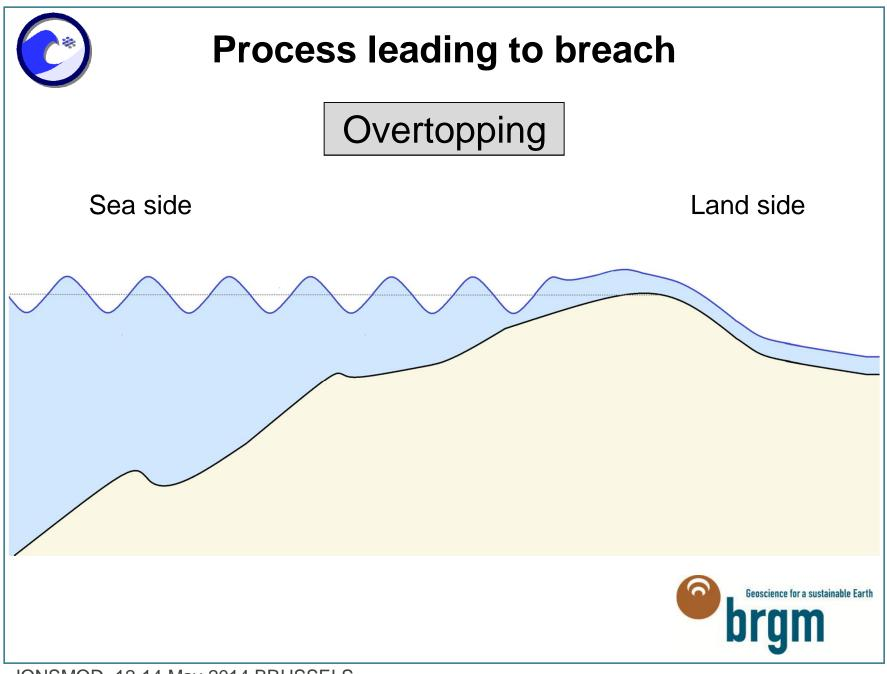
>Understand hydrodynamics and morphodynamics mechanisms at work on sand dunes during storm events

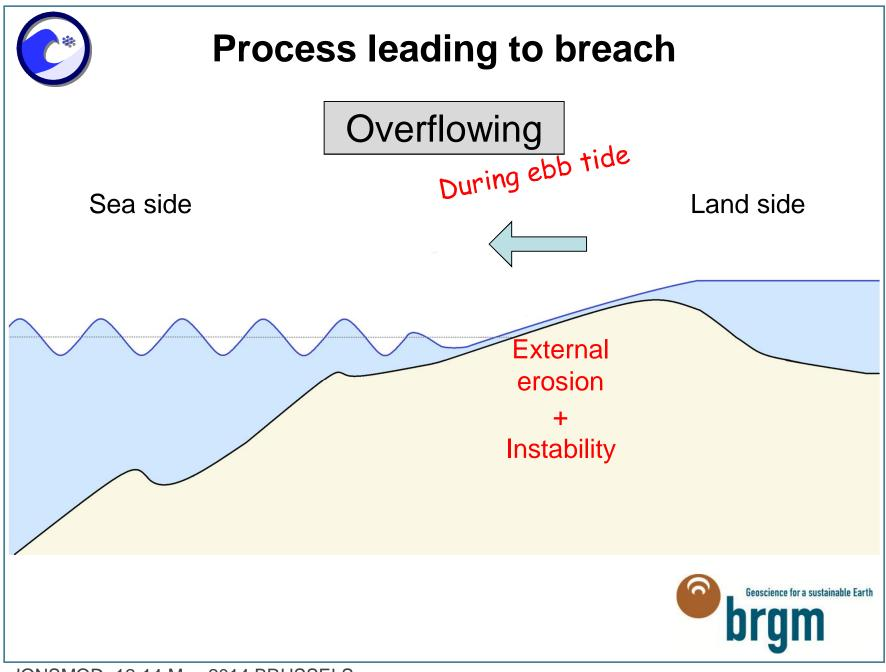
>Determine the feasibility of modelling sand dunes behavior during storms

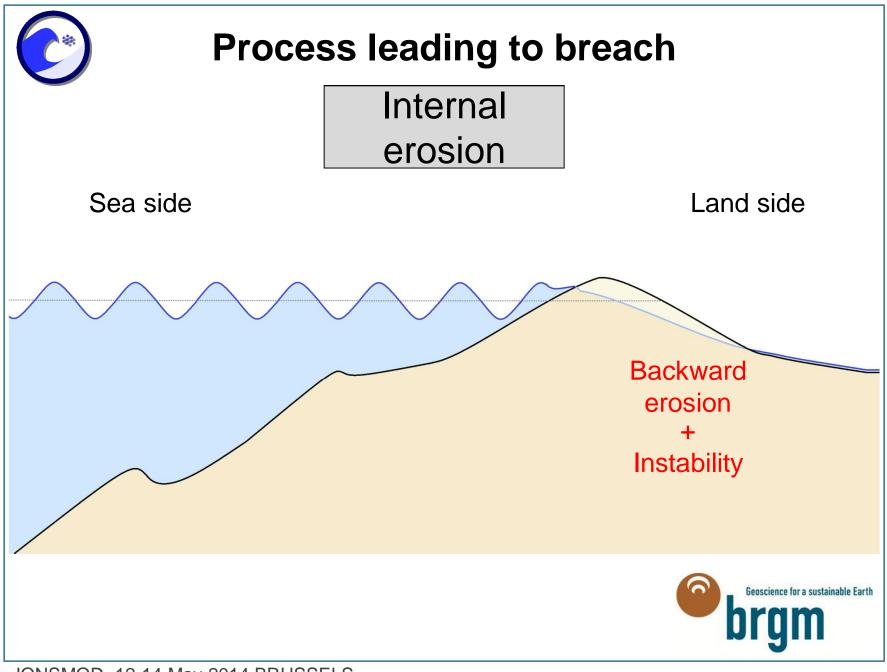


Contents
1.Breaching processes (hydrodynamics & morphodynamics)
2.Xynthia storm event
3. Description of the studied area and its behaviour
4.Modelling
5.Results
Geoscience for a sustainable Earth brgm









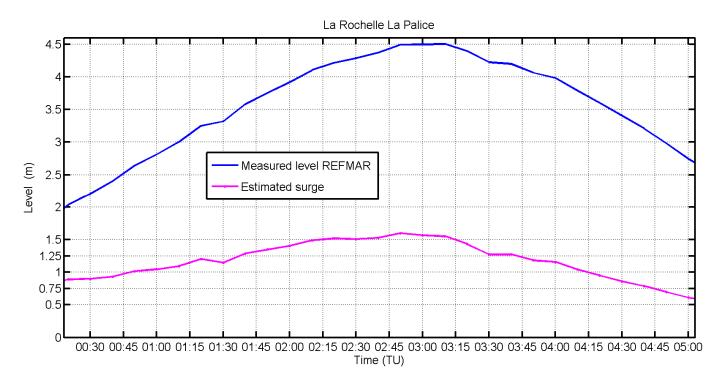


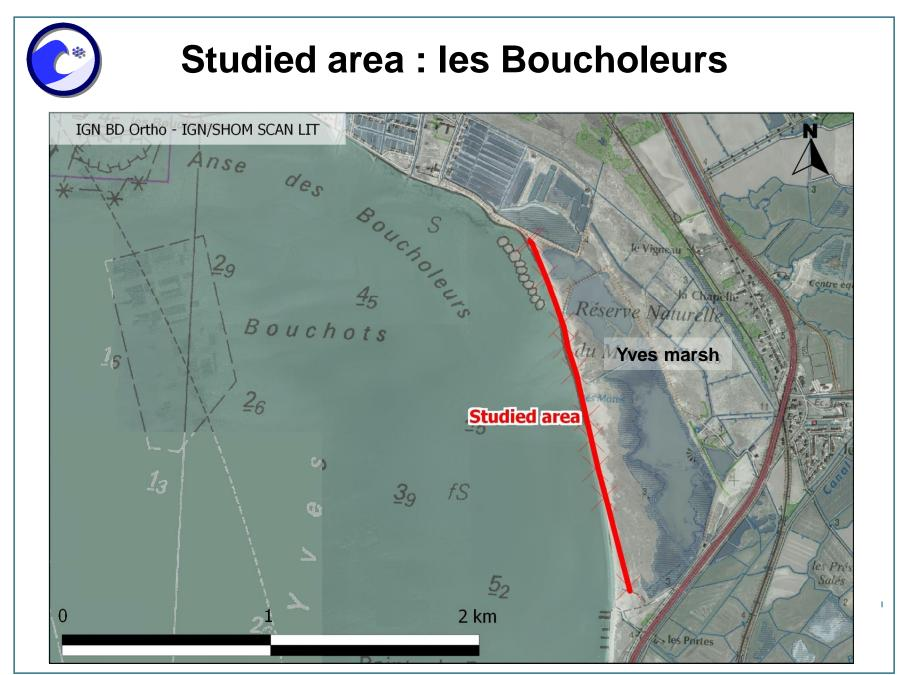


Water level during the storm

Tide gauge	La Rochelle – la Pallice (SHOM)
Max. Water height during storm	4,51m IGN69
Surge during high tide	1,53m
Water height for a 100-year return period	3,90 – 4,0 m IGN69

CETE de l'Ouest, data from SHOM/CETMEF/ port maritime de Nantes



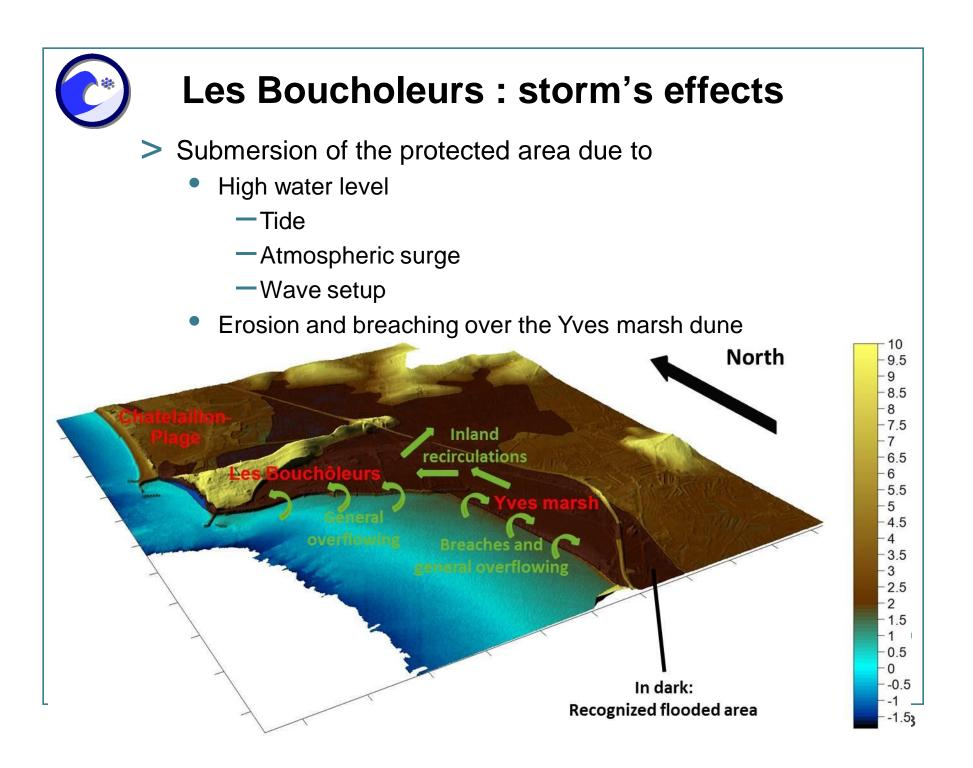


Studied area : les Boucholeurs

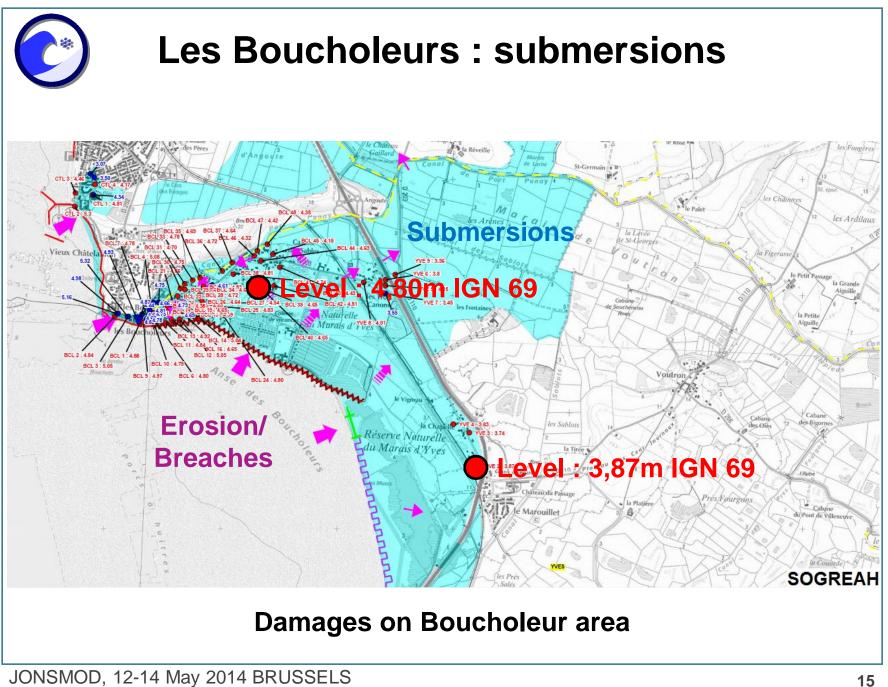
- > Sandy dunes
- Protecting Yves marshland (natural reserve)
 On Xynthia trajectory





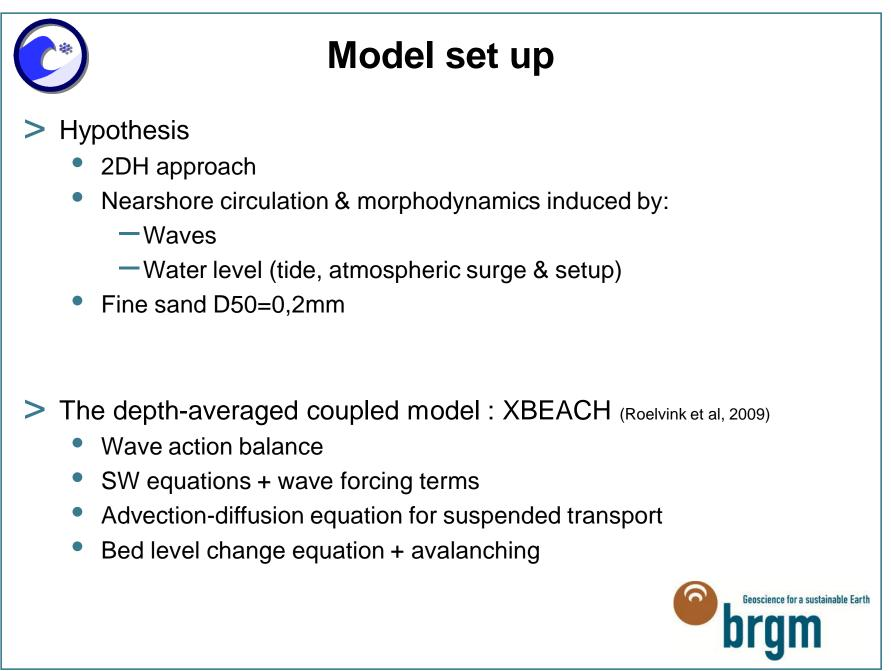


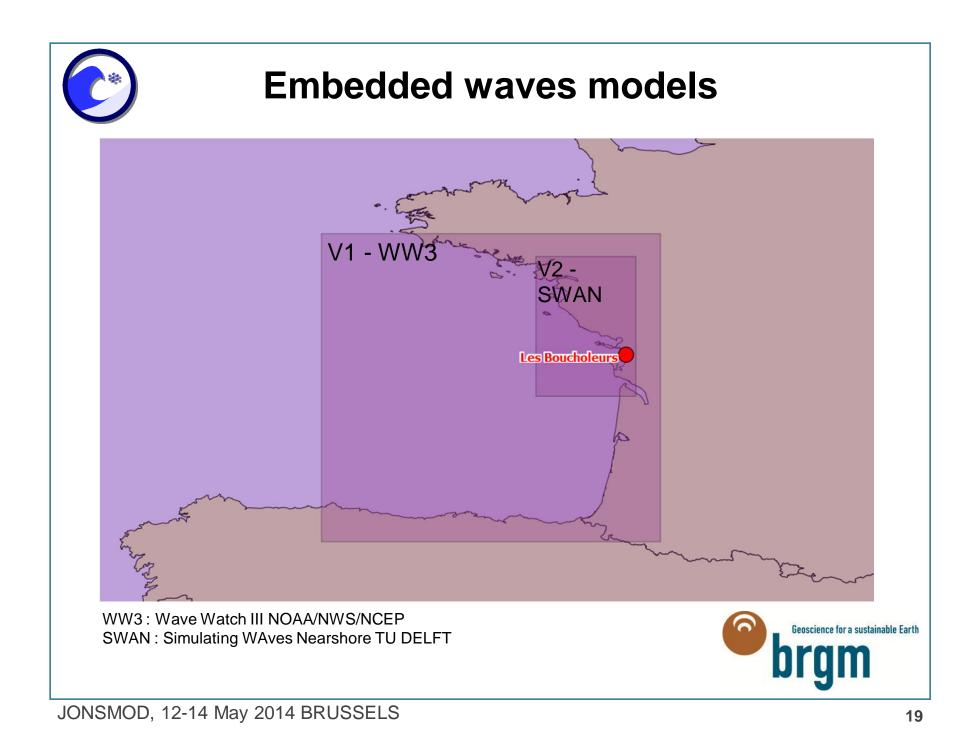


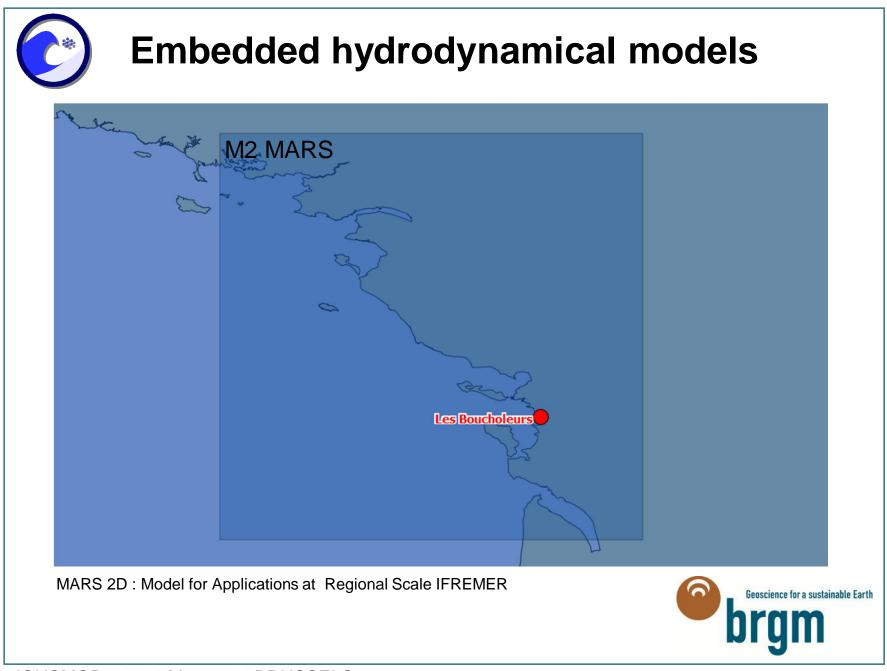


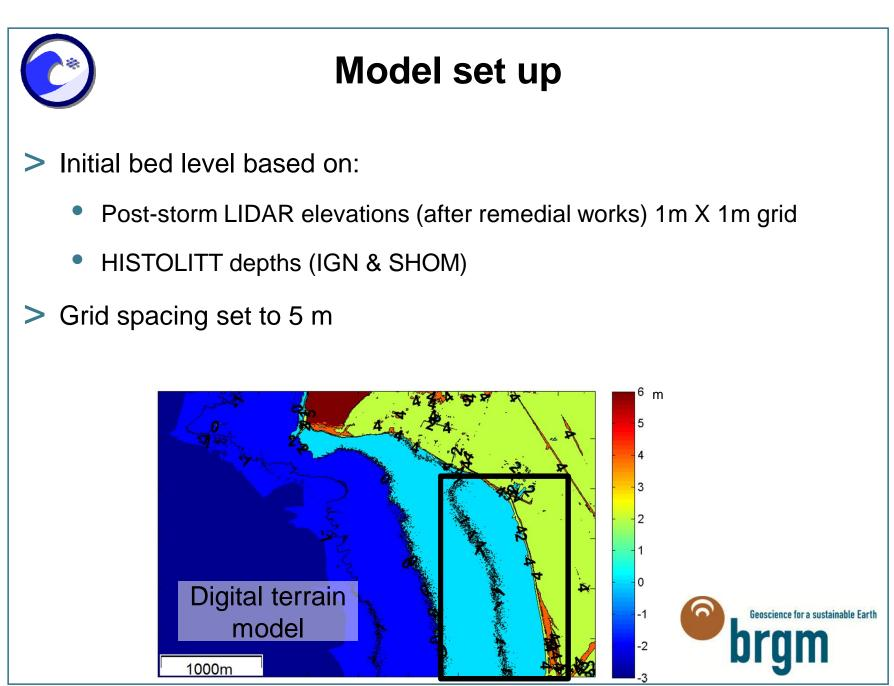




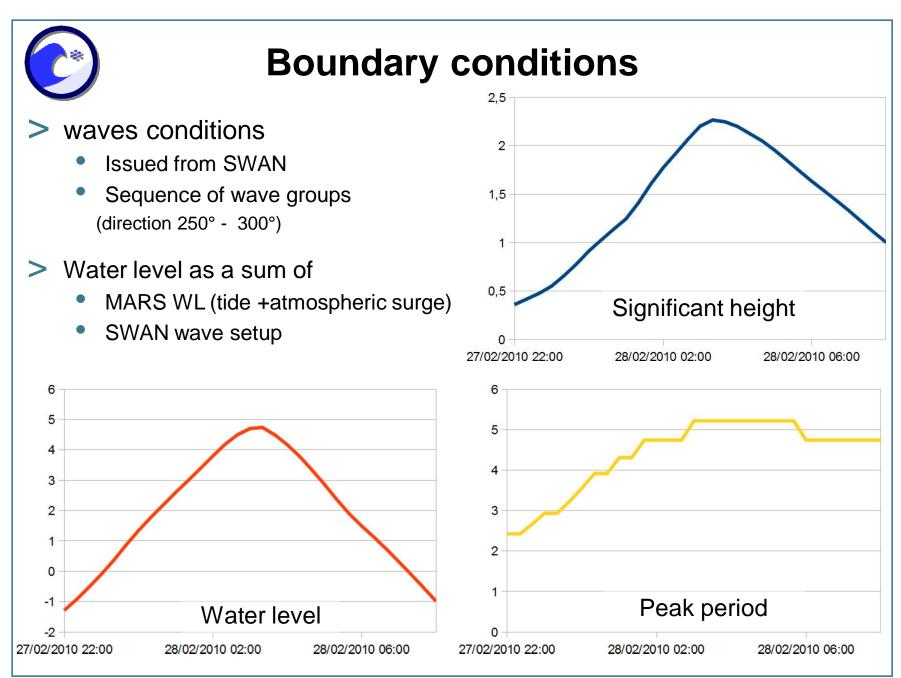




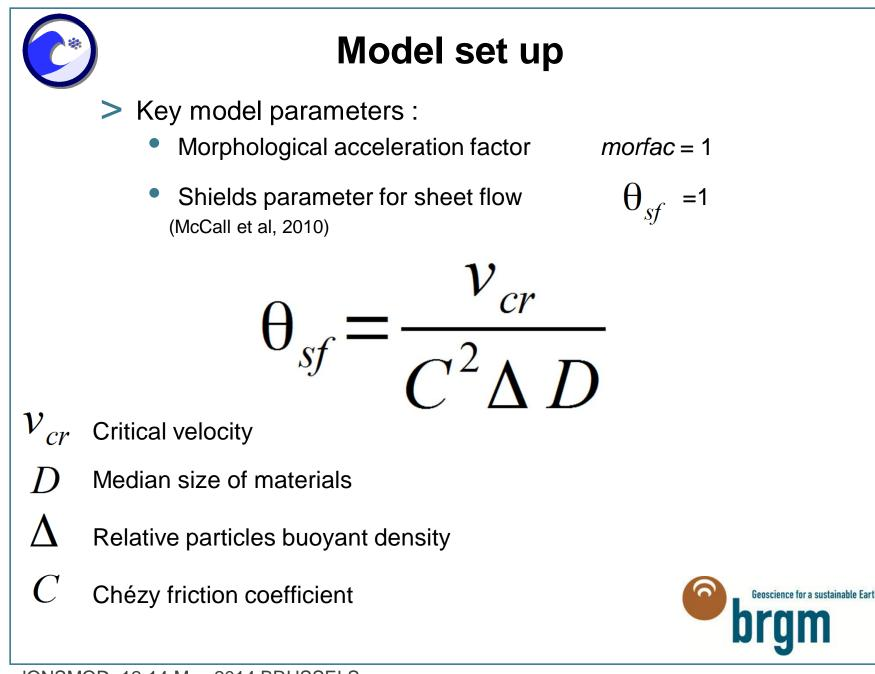


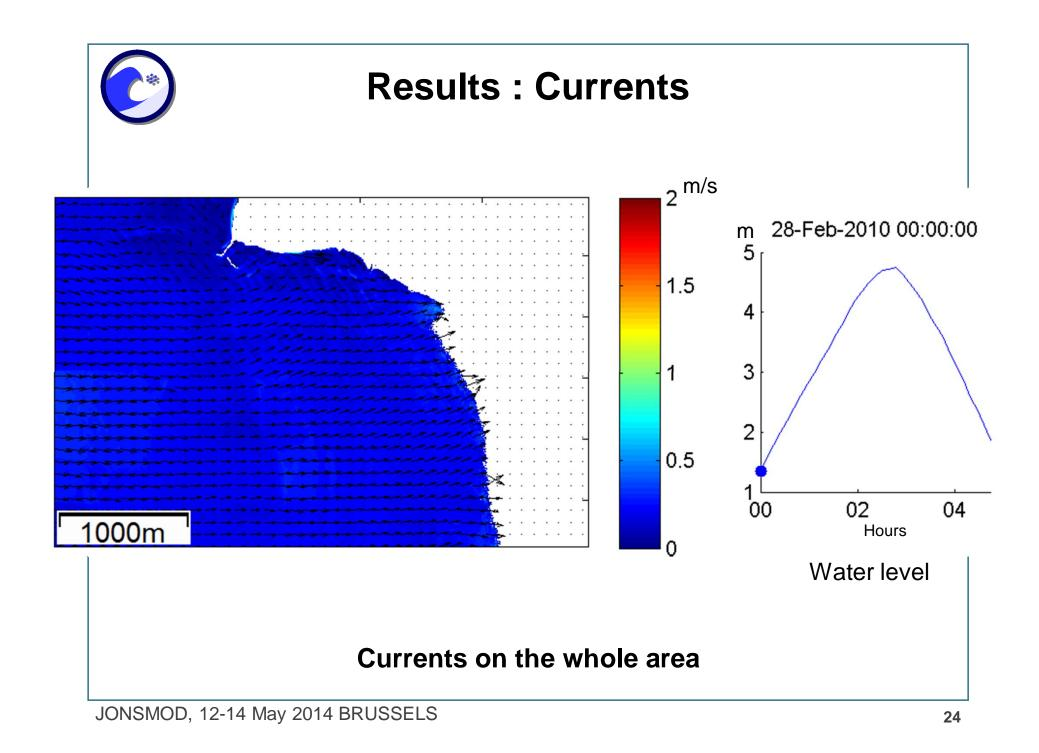


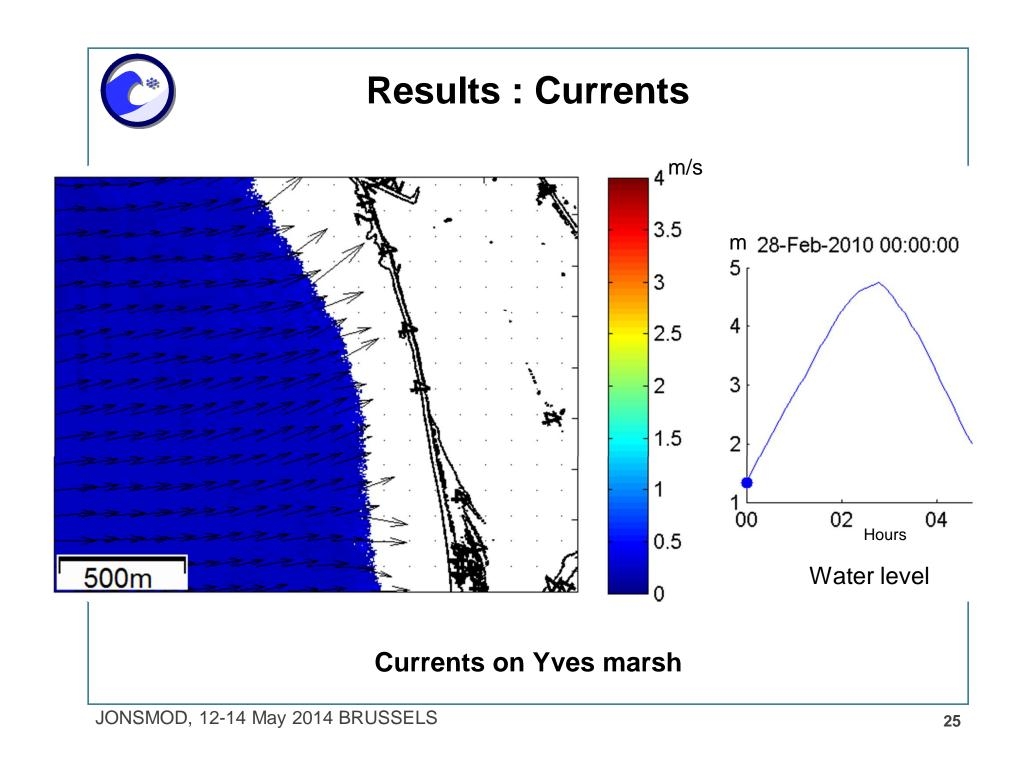
JONSMOD, 12-14 May 2014 BRUSSELS

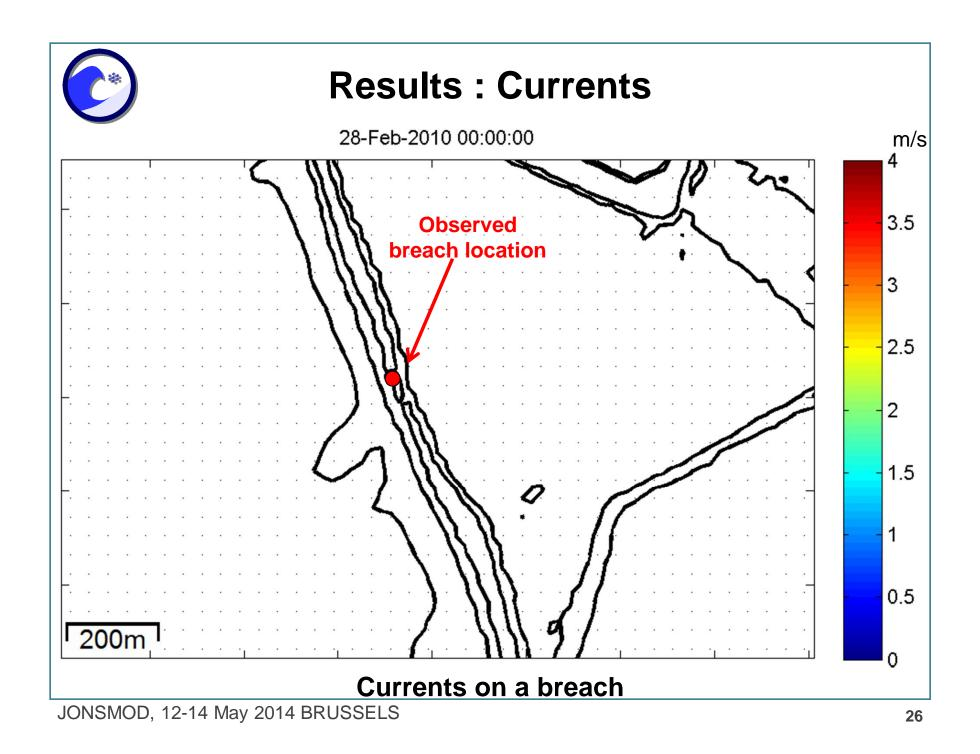


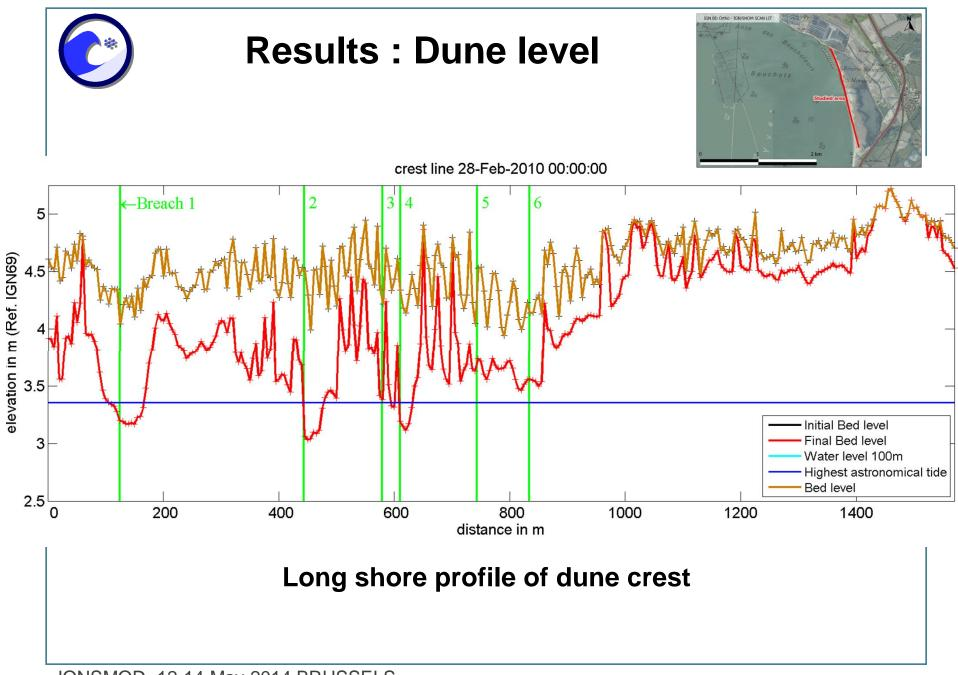
JONSMOD, 12-14 May 2014 BRUSSELS

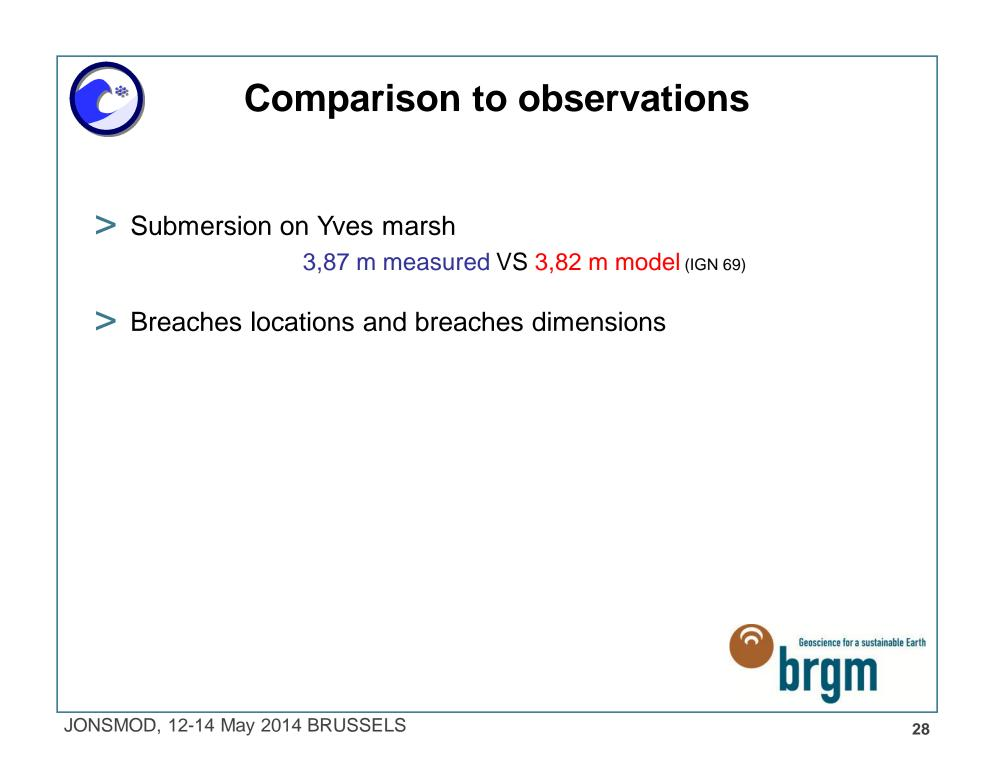


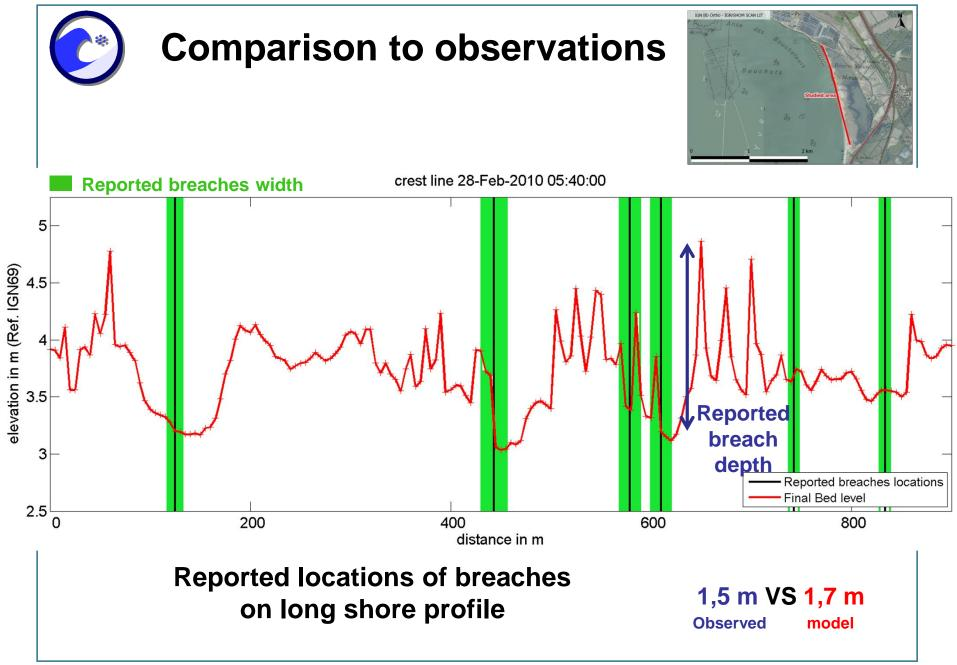


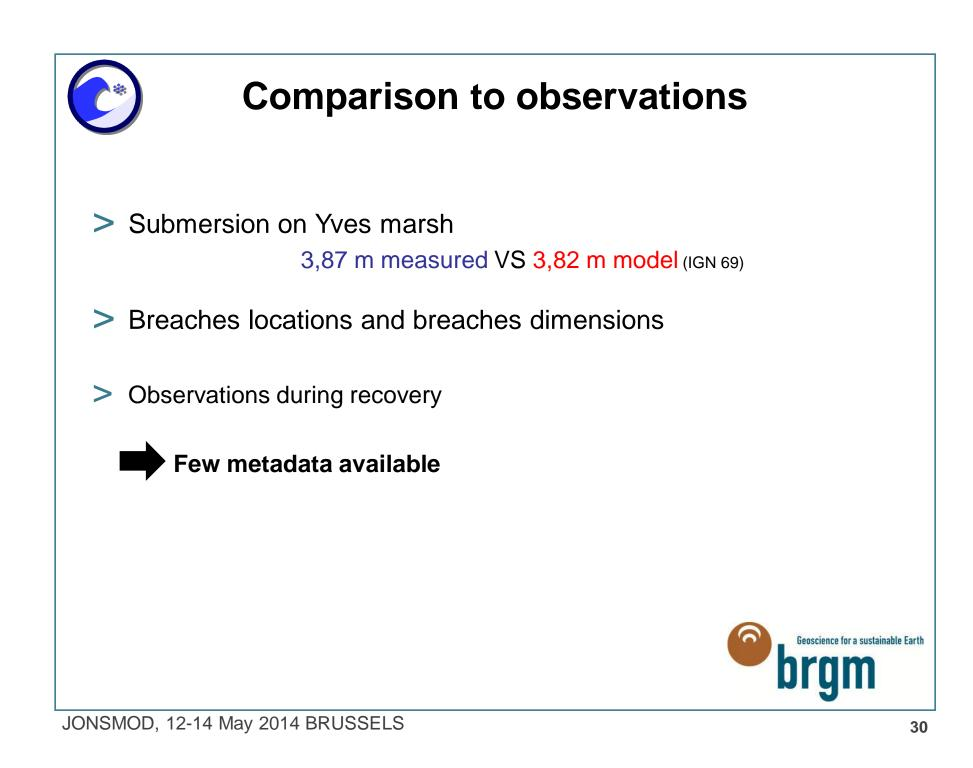


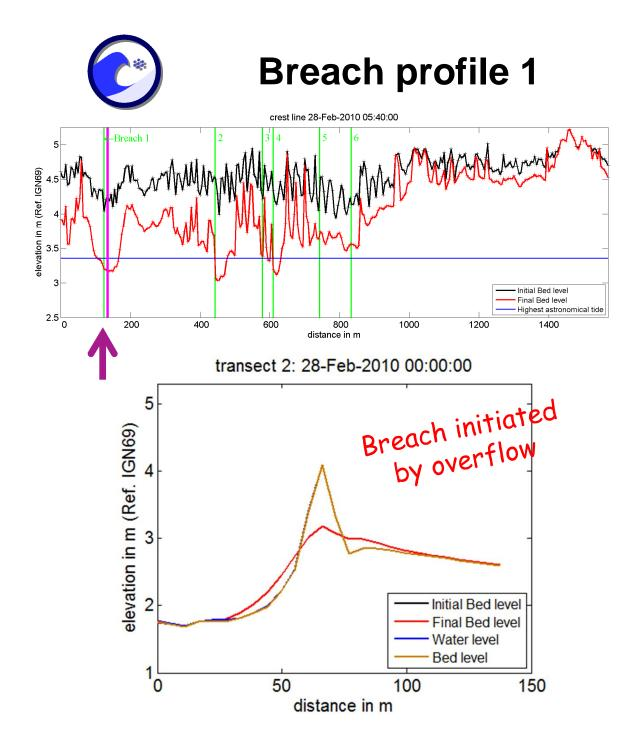


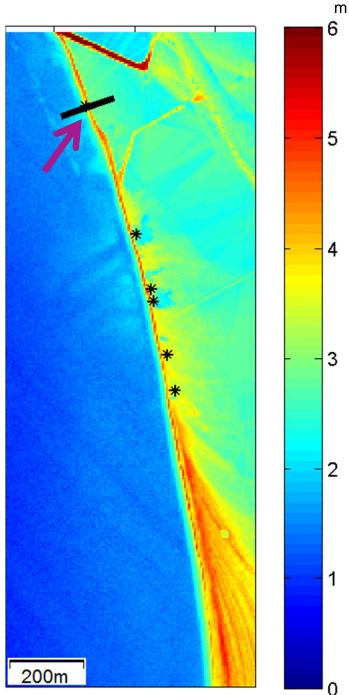


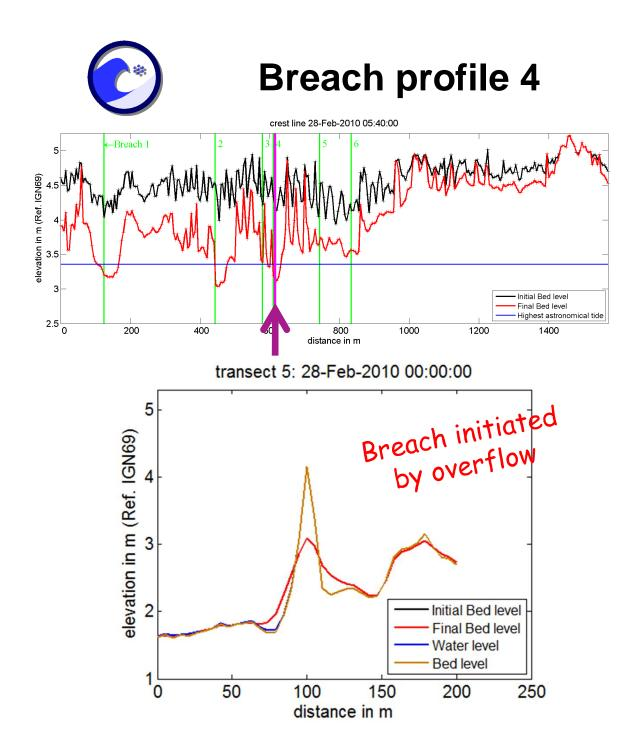


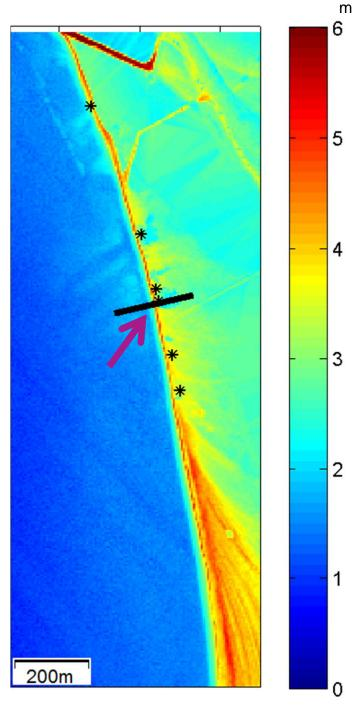


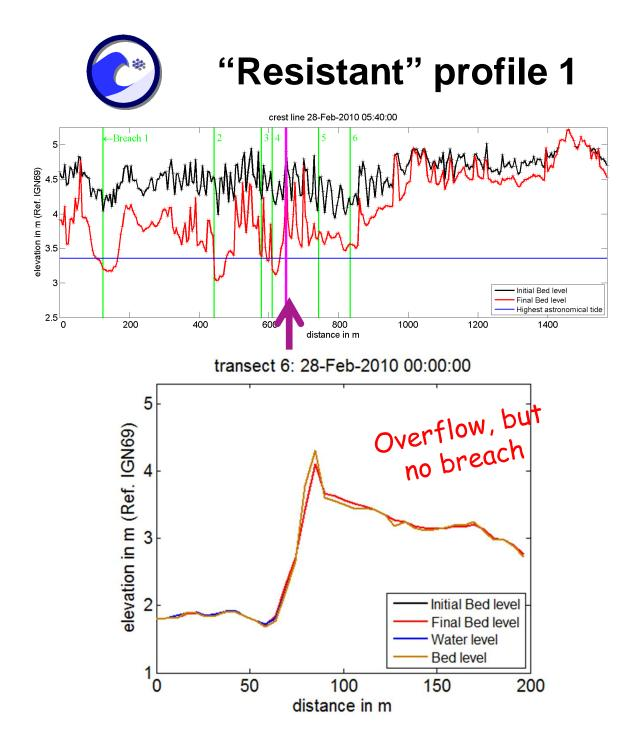


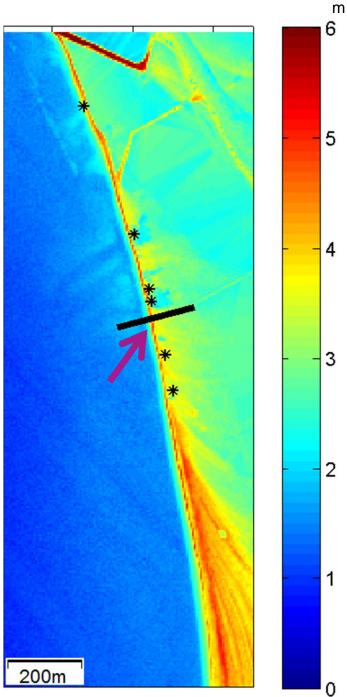


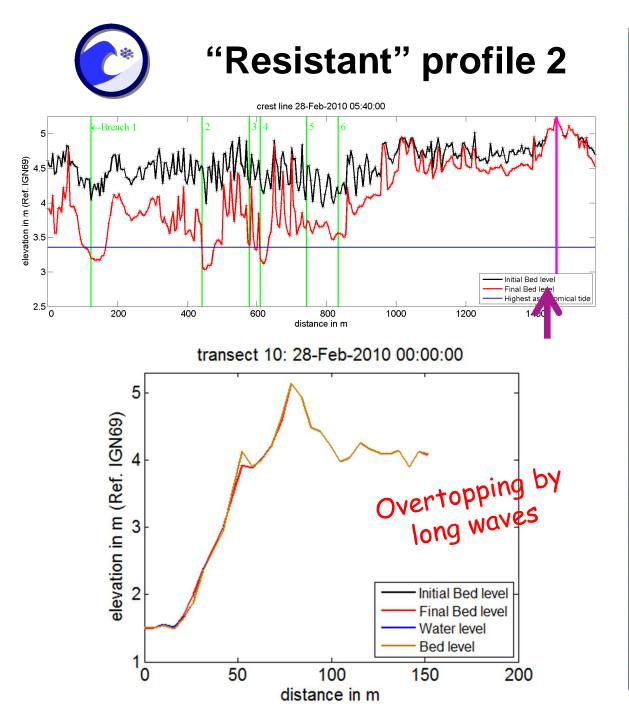


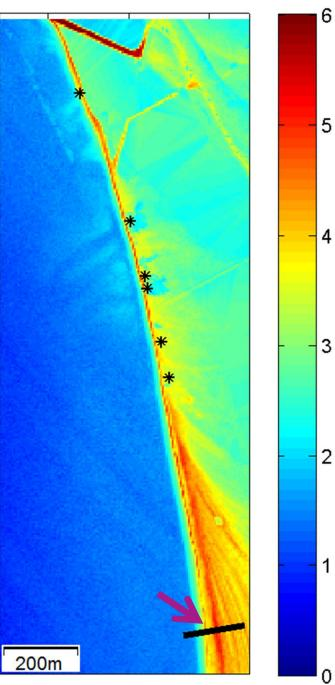




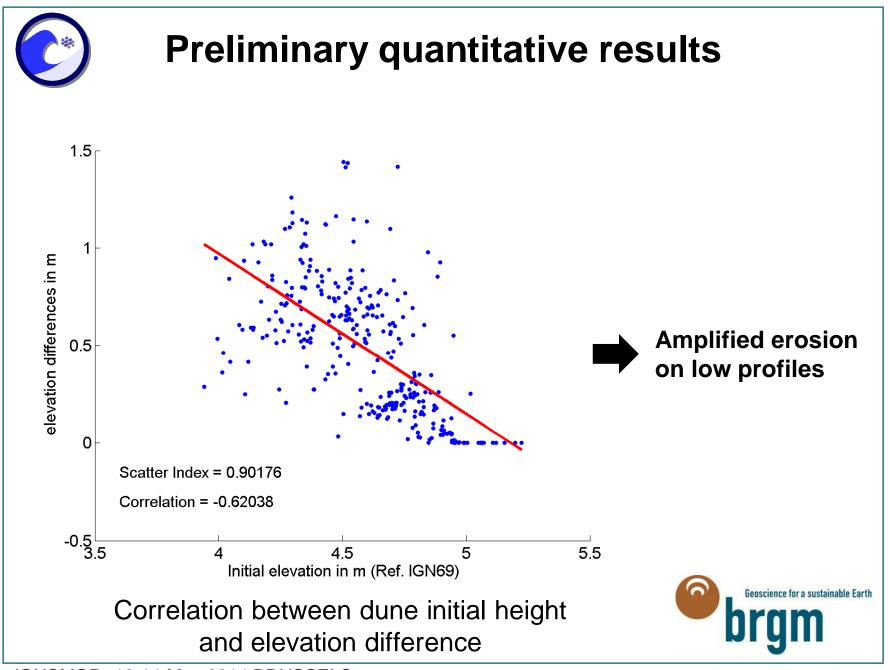


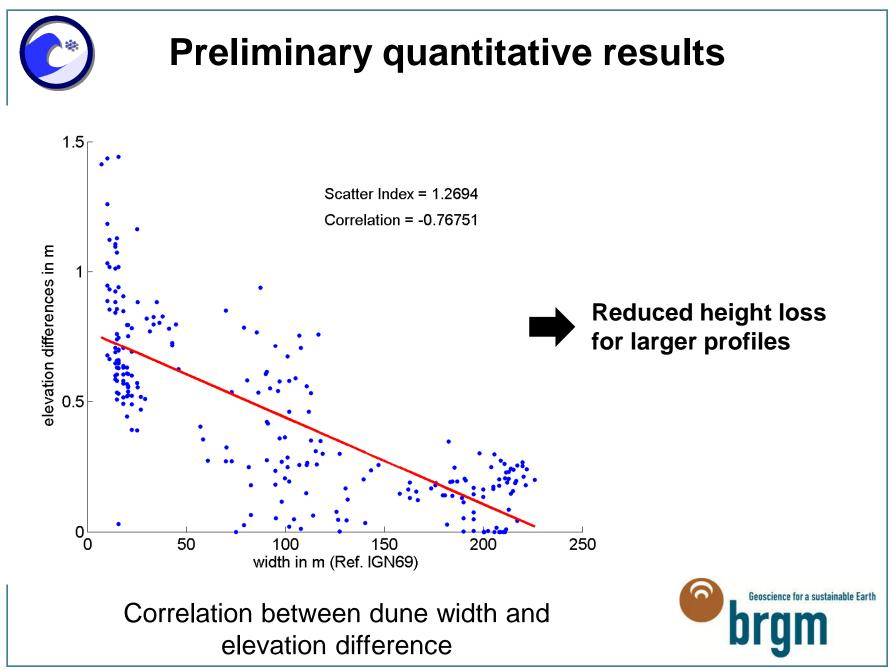




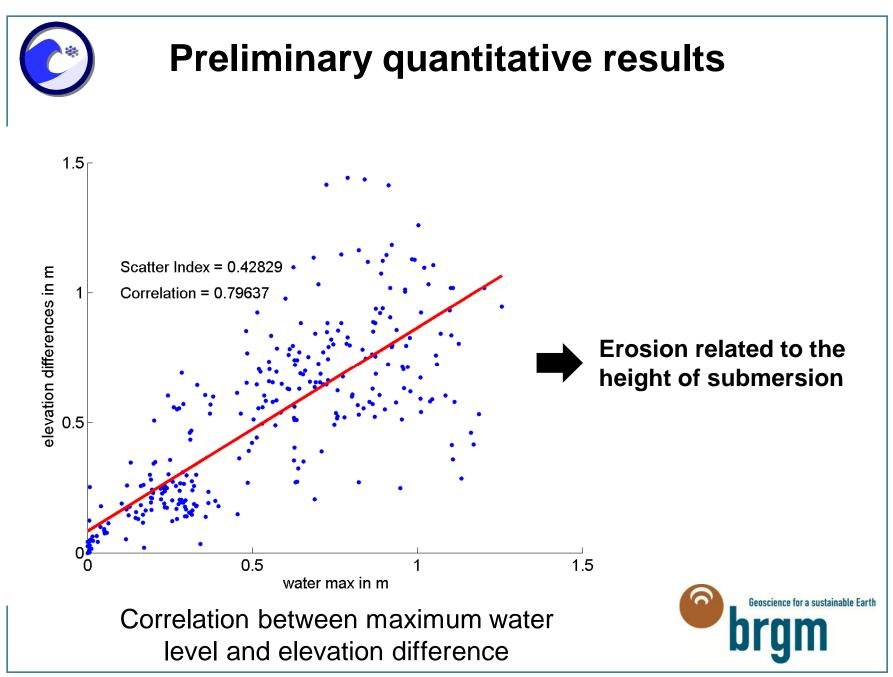


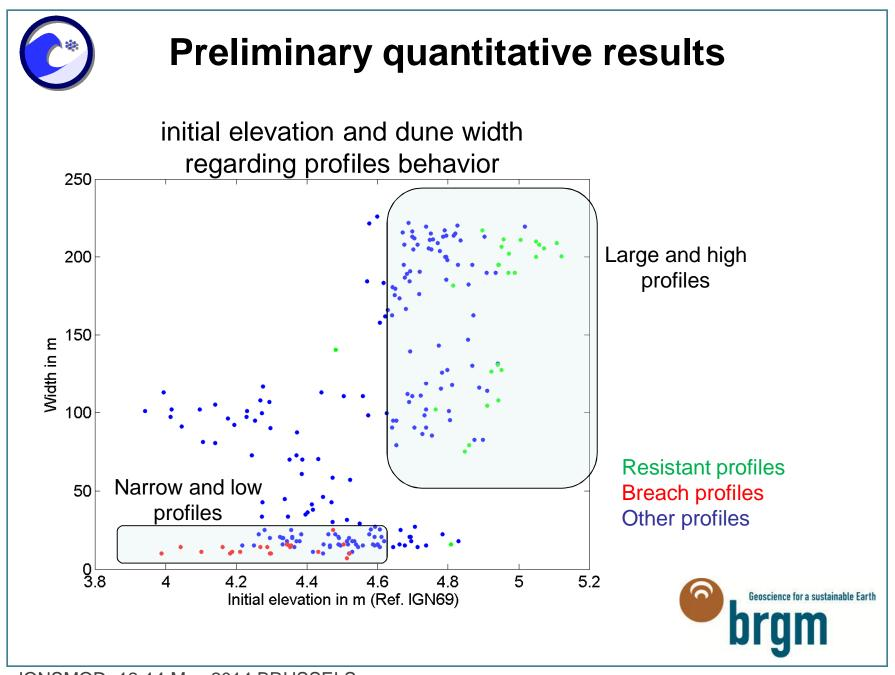
m





JONSMOD, 12-14 May 2014 BRUSSELS







Conclusions and perspectives

> Good reproducibility of the event

(water level over Yves marsh, breaches locations)

- > Opportunities for dynamic flood modeling including morphological evolution
- > Perspectives:
 - Improvement on breach and flooding modeling thanks to :
 - -Increased cross shore resolution
 - -Introduction of vegetation cover
 - -Improvement of the bed erodability (non erodable layers)





JONSMOD, 12-14 May 2014 BRUSSELS